

# Example Candidate Responses Paper 2

Cambridge IGCSE<sup>™</sup> Environmental Management 0680

Cambridge O Level Environmental Management 5014

For examination from 2019





In order to help us develop the highest quality resources, we are undertaking a continuous programme of review; not only to measure the success of our resources but also to highlight areas for improvement and to identify new development needs.

We invite you to complete our survey by visiting the website below. Your comments on the quality and relevance of our resources are very important to us.

www.surveymonkey.co.uk/r/GL6ZNJB

Would you like to become a Cambridge International consultant and help us develop support materials?

Please follow the link below to register your interest.

www.cambridgeinternational.org/cambridge-for/teachers/teacherconsultants/

### Copyright © UCLES 2019

Cambridge Assessment International Education is part of the Cambridge Assessment Group. Cambridge Assessment is the brand name of the University of Cambridge Local Examinations Syndicate (UCLES), which itself is a department of the University of Cambridge.

UCLES retains the copyright on all its publications. Registered Centres are permitted to copy material from this booklet for their own internal use. However, we cannot give permission to Centres to photocopy any material that is acknowledged to a third party, even for internal use within a Centre.

# Contents

Introduction	4
Question 1	6
Example Candidate Response – high	6
Example Candidate Response – middle	18
Example Candidate Response – low	30
Question 2	42
Example Candidate Response – high	42
Example Candidate Response – middle	46
Example Candidate Response – low	50
Question 3	55
Example Candidate Response – high	55
Example Candidate Response – middle	58
Example Candidate Response – low	

### Introduction

The main aim of this booklet is to exemplify standards for those teaching Cambridge IGCSE Environmental Management 0680 and Cambridge O Level Environmental Management 5014, and to show how different levels of candidates' performance (high, middle and low) relate to the subject's curriculum and assessment objectives.

In this booklet candidate responses have been chosen from June 2019 scripts to exemplify a range of answers.

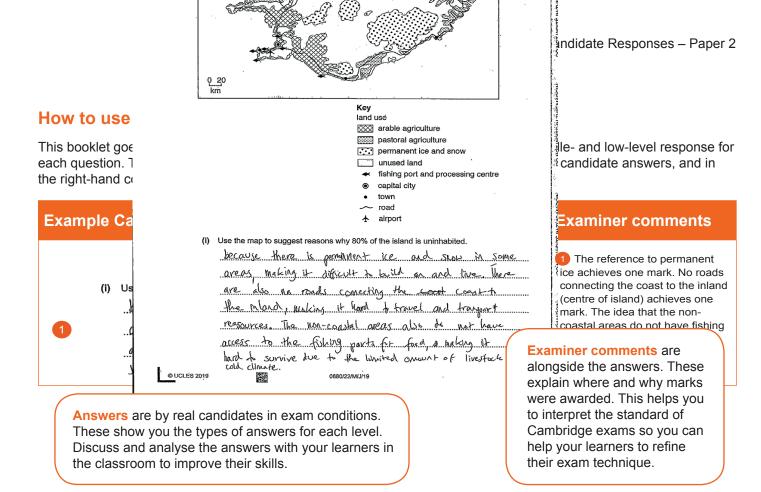
For each question, the response is annotated with a clear explanation of where and why marks were awarded or omitted. This is followed by examiner comments on how the answer could have been improved. In this way, it is possible for you to understand what candidates have done to gain their marks and what they could do to improve their answers. There is also a list of common mistakes candidates made in their answers for each question.

This document provides illustrative examples of candidate work with examiner commentary. These help teachers to assess the standard required to achieve marks beyond the guidance of the mark scheme. Therefore, in some circumstances, such as where exact answers are required, there will not be much comment.

The questions and mark schemes and pre-release material used here are available to download from the School Support Hub. These files are:

June 2019 Question Paper 22 June 2019 Paper 22 Mark Scheme

Past exam resources and other teacher support materials are available on the School Support Hub: www.cambridgeinternational.org/support



### How the candidate could have improved their answer

- In general, the candidate was less confident interpreting data and would have benefited from practising Assessment Objective 2 (Information handling and analysis) data-type questions.
- **(e)(i)** The candidate's value was just outside of the accepted range. The dash markers on the pie chart should have been used to help interpret pie charts such as this.

This section explains how the candidate could have improved each answer. This helps you to interpret the standard of Cambridge exams and helps your learners to refine their exam technique.

### Common mistakes candidates made in this question

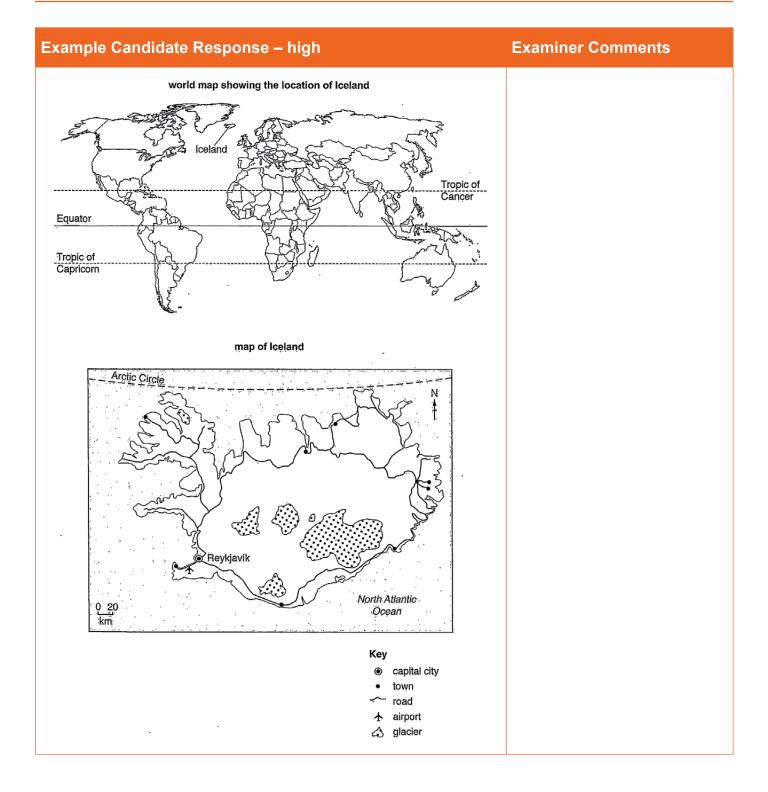
- (a)(i) Low achieving responses simply stated that people lived near the coast but did not give a reason for this.
- (a)(iii) A list of population for multiple bars without relating this to the overall population distribution was not enough for credit at this level.

Often candidates were not awarded marks because they misread or misinterpreted the questions.

Lists the common mistakes candidates made in answering each question. This will help your learners to avoid these mistakes and give them the best chance of achieving the available marks.

6

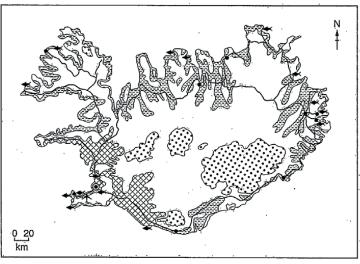
## **Question 1**



### Example Candidate Response – high, continued **Examiner Comments** Area of Iceland: 103 000 km<sup>2</sup> Population: 335878 (in 2017) Children per woman: 2.01 Life expectancy: 83 years Currency: Icelandic Krona (108.45 ISK = 1 USD) Language: Icelandic Climate of Iceland: temperate, moderated by North Atlantic current, cold, windy winters; damp, cool Terrain of Iceland: mostly volcanic plateau with some mountain peaks, volcanoes, glaciers, coastal Main exports of Iceland: fish and fish products, aluminium and ferrosilicon Iceland is an island in the North Atlantic Ocean. 80% of the island is uninhabited. Half of the population are located in the capital city, with smaller towns along the coast. The economy depends heavily on fishing. Since 2010, tourism has become the main economic growth area for the island, with the number of tourists each year reaching 4.5 times the Icelandic population. The island makes use of geothermal and hydro-electric power, which are available in large quantities.

### **Examiner Comments**

1 (a) The map shows how some of the land in Iceland is used.



Key

land use

arable agriculture

pastoral agriculture

permanent ice and snow

unused land

fishing port and processing centre

capital city

town

~ road

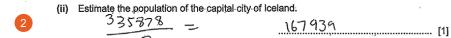
★ airport

(i) Use the map to suggest reasons why 80% of the island is uninhabited.

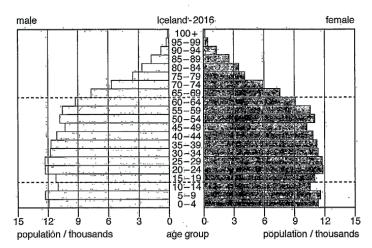
because there is permittent ice and show in some areas making it difficult to build an and live. There are also no roads connecting the coast to the mand, making it hard to travel and transport reasources. The non-coastal areas also do not have access to the fishing parts fit food, a haking it [3] hard to survive due to the limited amount of livestock in the cold climate.

1 The reference to permanent ice achieves one mark. No roads connecting the coast to the inland (centre of island) achieves one mark. The idea that the noncoastal areas do not have fishing ports achieves one mark. Three marks are awarded.

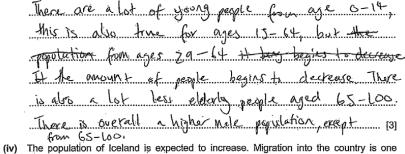
Mark for (a)(i) = 3 out of 3




(iii) The diagram shows the population pyramid for Iceland in 2016.



Describe the age distribution of Iceland's population in 2016.



(iv) The population of Iceland is expected to increase. Migration into the country is one reason for this.



### **Examiner Comments**

2 As the estimate is within the range 167 000 to 168 000, this response achieves one mark. Although this particular question is worth one mark only and no credit is awarded for working, it is good examination technique to show how an answer is obtained.

Mark for (a)(ii) = 1 out of 1

3 The observation that a lot of the population are between 15–64 achieves one mark.

The observation that there are fewer elderly people beyond 64 achieves one mark.

The observation that there is an overall higher male population achieves one mark. Three marks are awarded.

Mark for (a)(ii) = 3 out of 3

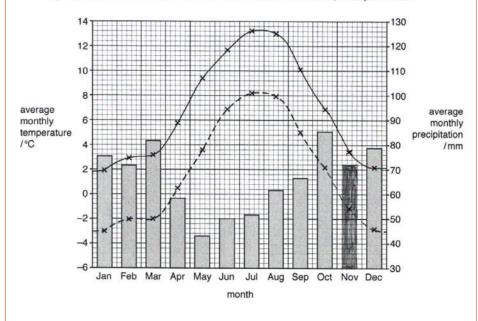
4 The response 'job opportunities' (employment) achieves one mark.

Similarly, the response 'war' (conflict) receives one mark. Two marks are awarded.

Mark for (a)(iv) = 2 out of 2

### **Examiner Comments**

(b) The graph shows climate data for a weather station near the capital city of Iceland.



Key

- - - - minimum average monthly temperature/°C
 maximum average monthly temperature/°C

average monthly precipitation/mm

(i) The table shows the climate data for November.

month	average monthly minimum temperature /°C	average monthly maximum temperature /°C	average monthly precipitation /mm
November	-1.2	3.4	72

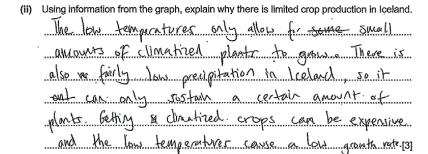
Complete the graph using the climate data for November.

The maximum temperature is plotted correctly. The minimum temperature is plotted correctly. Together, these achieve one mark. The precipitation plotting is correct; the shading matches the key and the width of the bar matches other bars. These achieve the other available mark. Two marks are obtained.

Mark for (b)(i) = 2 out of 2

[2]


### **Examiner Comments**



(c) Iceland imports a large number of bananas each year.


It is possible to grow bananas in greenhouses in Iceland. The greenhouses need artificial lighting because there are only 5 hours of daylight during the winter months. It takes 1.5 to 2 years to produce a crop from each banana plant in Iceland compared with a few months in tropical countries.

(i) Suggest reasons why Iceland does not export bananas to other countries to sell.



(ii) A controlled environment, such as a greenhouse, is one way to increase agricultural vields.

Describe two other techniques to improve agricultural yields.



The following responses achieve one mark each: low temperature, low growth rate, low precipitation. Three marks are achieved.

Mark for (b)(ii) = 3 out of 3

7 The following points achieve a mark each: the crop takes a long time to grow; there is limited profit – that is to say the produce cannot be competitively priced; greenhouses use more energy. Three marks are achieved.

Mark for (c)(i) = 3 out of 3

Two techniques are identified and described: the use of fertiliser and the use of genetically modified organisms. They achieve one mark each. Two marks are awarded.

Mark for (c)(ii) = 2 out of 2

9

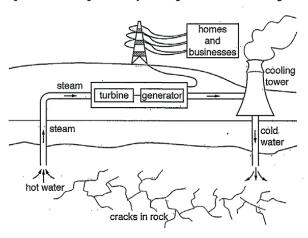
11

### Example Candidate Response - high, continued

### **Examiner Comments**

(d) Geothermal power is used to heat greenhouses and to generate electricity in Iceland.

The diagram shows how geothermally heated ground water is used to generate electricity.



 Use the diagram to describe how geothermally heated ground water is used to generate electricity.

The cold brater is pushed into the good ground, heated by the earth and flows through cracks to be sucked out as let bruter and then steam. The steam tornes as the turbine which turns it into mechanical energy to the which is then turned to electrical energy by the generator before the water is coaled and pumped into the Earth Agonto.

[4]


(ii) Geothermal power is a renewable energy resource.

State one other renewable energy resource.

Solar power [1]

(iii) 'Using geothermal power for electricity generation is less harmful to the environment than using fossil fuels.'

To what extent do you agree with this statement? Give reasons for your answer.



The candidate identifies and describes four points: cold water is pushed (forced) into (under) the ground; it is heated in the earth and flows through the cracks; the hot water then becomes steam and the steam turns the turbines. The response achieves all four marks.

Mark for (d)(i) = 4 out of 4

The response 'solar power' achieves one mark.

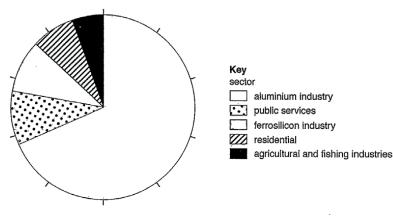
Mark for (d)(ii) = 1 out of 1

The candidate explains that geothermal power does not produce carbon dioxide and does not produce sulfur dioxide. It does not therefore contribute to acid rain or add to the greenhouse effect. All four marks are awarded.

Mark for (d)(iii) = 4 out of 4

### **Examiner Comments**

(e) The pie chart shows the percentage electricity consumption for different sectors in Iceland for 2013.




(i) Determine the total percentage electricity consumption for all the sectors of industry in Iceland.

5+68+8=81

(ii) The agricultural and fishing industries have the lowest percentage electricity consumption for the industry sector.

Suggest reasons why this information cannot be used to predict the economic importance of these two industries.



12 The candidate has not calculated the correct answer; 81 is outside of the accepted range of 82–83. Therefore, no credit is given.

Mark for (e)(i) = 0 out of 1

13 The candidate notes that fishing boats use gasoline or diesel instead of electricity but does not explain why this information cannot be used to predict economic importance. One mark is achieved.

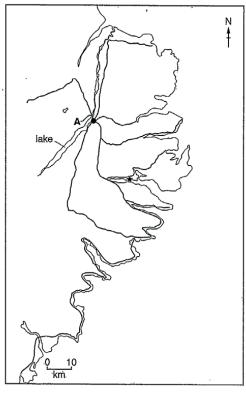
Mark for (e)(ii) = 1 out of 2

13

### **Examiner Comments**

A company wants to expand the aluminium industry in Iceland by building a new aluminium smelter. The smelter requires a large supply of fresh water and electricity.

The map shows a proposed location, A, for the smelter near the east coast of iceland.



Key

- port
- proposed location of the smelter

(i) Estimate the distance by road from the port to the proposed location of the smelter.

45	lena	141
	кm	[1]

Suggest how the new smelter could be supplied with the fresh water it needs.

They	CAN USO	. the	neaby	Laik	し.		
, <u>.</u>				,			
			, <del>,</del>			,	[1

(iii) Explain why an environmental impact assessment is needed before the smelter can be built.

So the	environ m	ental in	pact of	the sha	smeltor
can be	monitered	and if i	t needs t	is be revi	wed
	Know Low				

14 This estimation of 45 is outside the accepted range of 32-38. Therefore, no credit is awarded.

Mark for (f)(i) = 0 out of 1

15 The response 'from the lake' gains one mark.

Mark for (f)(ii) = 1 out of 1

16 The candidate correctly explains that the environmental impact will need to be monitored to see if it needs to be removed (demonstrating their knowledge of the idea of safeguarding once operating). They also point out that it may be necessary to know how to rehabilitate the area (i.e. the idea of remediation). Both marks are achieved.

Mark for (f)(iii) = 2 out of 2

16

### **Examiner Comments**

(iv) The company decided to use a questionnaire to find out people's views on expanding the aluminium industry.

Part of the questionnaire is shown.

	percentage response		
	yes	no	do not know
Would you like more employment opportunities in Iceland?	63	23	14
Are you in favour of Iceland becoming a wealthier country?	75	15	10
Do you think Iceland should rely mainly on fishing and tourism for its economy?	36	52	12

The company used information from the questionnaire to conclude that people did not object to expanding the aluminium industry in Iceland.

Do you agree with their conclusion? Give reasons for your answer.

No, because they did not ask them about the aluminium industry specifically and did not ask them about any of the environmental risks that come with the industry [2]

(v) The company selected people who work in the aluminium industry in Iceland to complete the questionnaire.

Suggest two limitations of this sampling method.

1 It hespit allow the general public to popler complete

It the questionnaire

2 It doesn't allow young people or retired people

to 40 complete the question naire.

The candidate observes that recipients are not asked about the aluminium industry but did not state that either the questions are biased, leading or unclear. Only one mark is therefore achieved.

Mark for (f)(iv) = 1 out of 2

The candidate makes one correct observation that the sample choice does not allow the general public to complete the questionnaire (that it is therefore not representative of the population). Their second limitation is a subset of the first, rather than a further point. One mark is achieved.

Mark for (f)(v) = 1 out of 2

### **Examiner Comments**

(g) Fluorides are gaseous chemicals produced during the smelting of aluminium.

A cattle farmer living near an aluminium smelter is concerned about the level of fluorides in the crops that the cattle eat.

The farmer tests samples of the crops at different distances from the aluminium smelter.

The farmer records the results in a notebook.



sample A was 50m from the smelter and the level of fluoride was  $21\,\mathrm{mg/kg}$ 

sample B was 500m = 11 of fluoride

sample C = 5km and the level of fluoride was 9mg/kg

(i) Present the results in a suitable table.


/////	distance (m)	amount of provide un
Samy le	50	21
Sample B	500	11
sample	5000	9



(ii) The permitted safe level of fluorides in crops for cattle is 30 mg/kg.



Is the farmer right to be concerned about the level of fluorides in the crops? Give a reason for your answer.



19 Full marks are achieved for this question. The table has column/ row headings; the units are correct with m for distance and mg/kg for level of fluoride; the 3 sets of data are correct, including the conversion of 5 km to 5000 m. Three marks are achieved.

Mark for (g)(i) = 3 out of 3

[3]

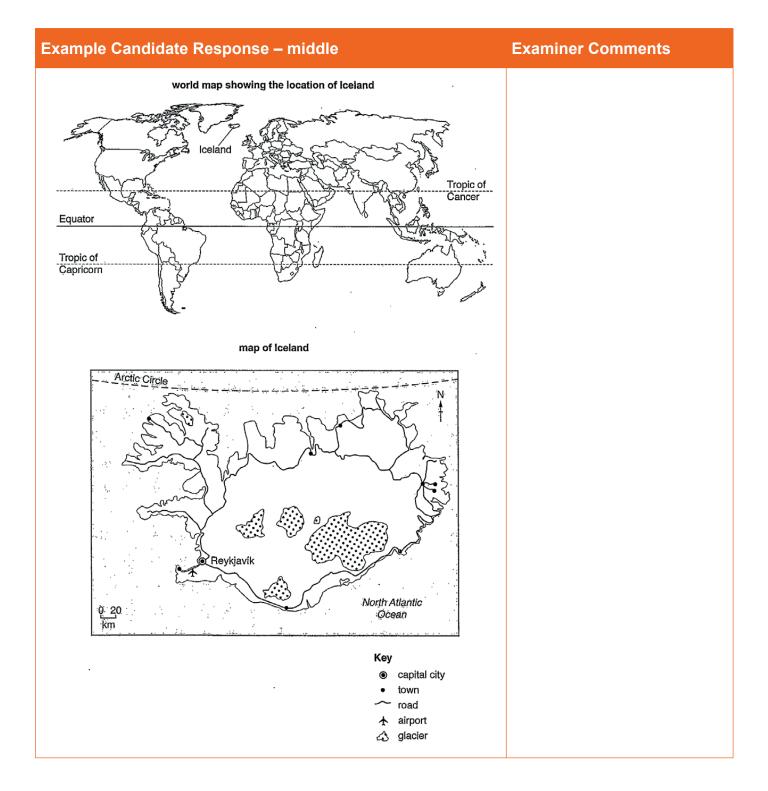
20 A correct conclusion and reason are given. The answer is 'no' and there is reference to the maximum level. One mark is achieved.

Mark for (g)(ii) = 1 out of 1

Total mark awarded = 38 out of 43

### How the candidate could have improved their answer

- In general, the candidate was less confident interpreting data and would have benefited from practising Assessment Objective 2 (Information handling and analysis) data-type questions.
- (e)(i) The candidate's value was just outside of the accepted range. The dash markers on the pie chart should have been used to help interpret pie charts such as this.
- (e)(ii) The candidate only provided one comment for a two-mark question. It was important to read questions carefully to identify the command word and other instructions in the question. This question asked the candidate to suggest reasons.
- **(f)(i)** The candidate was not confident interpreting a scale drawing and their response was significantly outside the accepted range of 32–38.
- **(f)(iii)** The candidate has been awarded a mark for the idea of safeguarding once the smelter was in operation. Their response could have been clearer by including a more specific named safeguard such as monitoring waste or emissions.
- **(f)(iv)** The candidate could have referenced the leading questions. The candidate's response 'not asking about environmental risks' was a reverse argument of their first answer 'did not ask them about the aluminium industry'. The question asked the candidate to 'give reasons' for their answer. One reason developed could not achieve two marks.
- **(f)(v)** The candidate's second response was a repeat of their first limitation. A valid suggestion would have been that the people questioned had a vested interest or there was no information on the number of people being questioned.

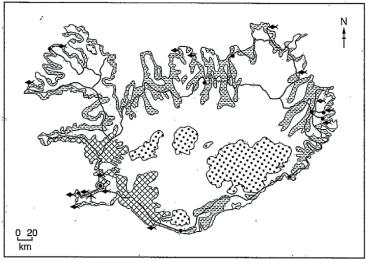


Example Candidate Response – middle, continued	Examiner Comments
Area of Iceland: 103 000 km <sup>2</sup>	
Population: 335878 (in 2017)	
Children per woman: 2.01	
Life expectancy: 83 years	
Currency: Icelandic Krona (108.45 ISK = 1.USD)	
Language: Icelandic	
Climate of Iceland: temperate, moderated by North Atlantic current, cold, windy winters; damp, cool summers	
Terrain of Iceland: mostly volcanic plateau with some mountain peaks, volcanoes, glaciers, coastal bays	
Main exports of Iceland: fish and fish products, aluminium and ferrosilicon	
Iceland is an island in the North Atlantic Ocean. 80% of the island is uninhabited. Half of the population are located in the capital city, with smaller towns along the coast. The economy depends heavily on fishing. Since 2010, tourism has become the main economic growth area for the island, with the number of tourists each year reaching 4.5 times the Icelandic population. The island makes use of geothermal and hydro-electric power, which are available in large quantities.	

### **Example Candidate Response – middle, continued**

### **Examiner Comments**

1 (a) The map shows how some of the land in Iceland is used.



Key

land use

arable agriculture

pastoral agriculture

permanent ice and snow

unused land

← fishing port and processing centre

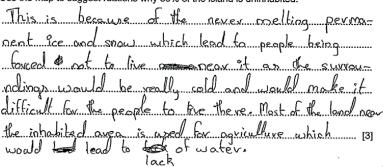
capital city

town

~ road

★ airport

(i) Use the map to suggest reasons why 80% of the island is uninhabited.



1 The candidate correctly identifies the permanent ice as a reason. However, the suggestion that there would be insufficient water as a result of its use in agriculture, is not relevant to the question and did not gain credit. One mark is gained.

Mark for (a)(i) = 1 out of 3

### Example Candidate Response – middle, continued

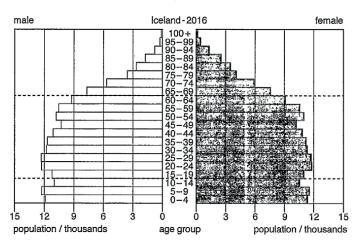
### **Examiner Comments**

(ii) Estimate the population of the capital city of Iceland.

2

16,000 [1]

(iii) The diagram shows the population pyramid for Iceland in 2016.



Describe the age distribution of Iceland's population in 2016.

In 2016, most of the population of ages

when 25 to 34 have a population of avoind

the 12,000 more. The age group from 15 to 64

bend to be higher population them the ages from

65 to 100+. This is because they get old and they

have less energy fight sick and dree people of the 131 are
age of 15 to 64 tend to be have a higher population as they more
The population of Iceland is expected to increase. Migration into the country is one healthy.

reason for this.

State two factors affecting migration.

1 Lack of jobs. So they migrate to another country.
2 Weather climate. Racism. Inequality. Education

2 The estimated figure is incorrect. No marks are achieved.

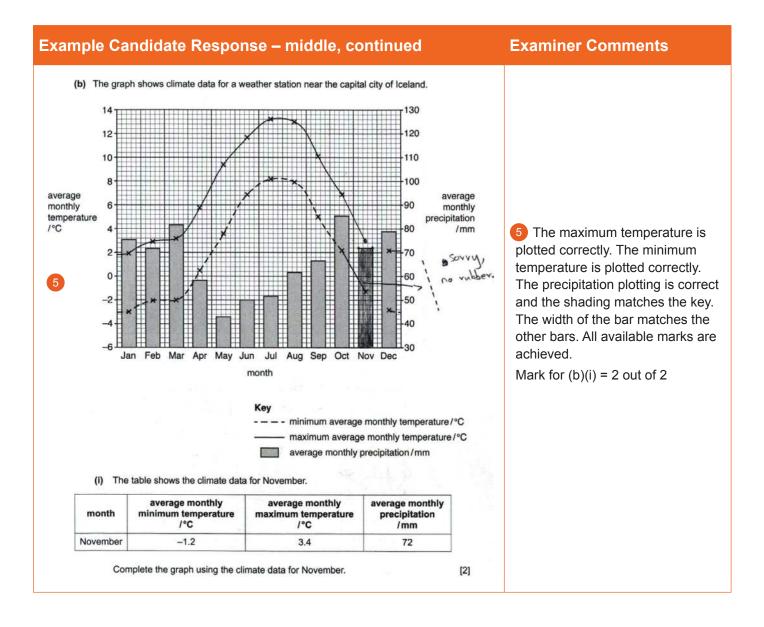
Mark for (a)(ii) = 0 out of 1

3 The candidate makes one correct observation that most of the population fall between 15–64. One mark is achieved.

Mark for (a)(ii) = 1 out of 3

4 Both available marks are attained in this response.
One mark for the lack of jobs (employment) and another for education. Weather, climate and racism are ignored as they do not contradict the accepted response.

Mark for (a)(iv) = 2 out of 2

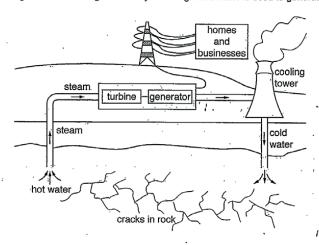


### Example Candidate Response - middle, continued **Examiner Comments** (ii) Using information from the graph, explain why there is limited crop production in Iceland. 6 6 While the reason given is that crop production is there is not enough rain, there is no reference to how the lack of rain limits crop growth. The rest uction. During the Crop Production & Maring the the of the value of bananas each year. of the response is a repeat of the least information in the question 'limited crop production'. Only one mark is It is possible to grow bananas in greenhouses in Iceland. The greenhouses need artificial lighting because there are only 5 hours of daylight during the winter months. It takes 1.5 to achieved. 2 years to produce a crop from each banana plant in Iceland compared with a few months in tropical countries. Mark for (b)(ii) = 1 out of 3 (i) Suggest reasons why Iceland does not export bananas to other countries to sell, Although not on the mark scheme, the reference to 'less daylight making it difficult to grow xst.wi.w..paix bananas' is creditworthy as it explicitly states cause and effect panana and is a valid reason. One mark is achieved. demand for such things increased, and sthe [3] appearment cannot take avisk and export them. A controlled environment, such as a greenhouse, is one way to increase agricultural Mark for (c)(i) = 1 out of 3 yields. 8 Irrigation is one creditworthy Describe two other techniques to improve agricultural yields. technique. One mark is achieved. Irrigation - Planting at more plants Mark for (c)(ii) = 1 out of 2 [2]

### **Examiner Comments**

(d) Geothermal power is used to heat greenhouses and to generate electricity in Iceland.

The diagram shows how geothermally heated ground water is used to generate electricity.



 Use the diagram to describe how geothermally heated ground water is used to generate electricity.

· «I \

11)

The hot water underground that is being heated geothermally as is gone into the tunnel containing steam and this way the water would get more heated/warmer as steam is mixed with it. It is then goes to the turbine is connected where electricity is produced. The turbine is connected

to an generater that would generate the electricity to the homes and send some of the steam to the cooling towar[4] where it gets cooled and the cold water goes underground Geothermal power is a renewable energy resource. and fills the cracks in rocks.

State one other renewable energy resource.

Solar Energy - Wind Itidal [1]

(iii) 'Using geothermal power for electricity generation is less harmful to the environment than using fossil fuels.'

To what extent do you agree with this statement? Give reasons for your answer.

harmful as when it is burned it releases

toxic gases into the surroundings which would

obviously destroy the land it and people fanimals

living nearby would have breathing stopplems/authora

The animals would get sick by breathing in the gas

good choice as it takes millions as of years

9 The candidate correctly refers to cold water going underground. This achieves one mark. The processes in the rest of the response are poorly described.

Mark for (d)(i) = 1 out of 4

10 This response is valid as a suggested alternative energy resource. One mark is achieved.

Mark for (d)(ii) = 1 out of 1

11 The response is not specific enough at this level and contains no creditworthy reasons. No marks are achieved.

Mark for (d)(iii) = 0 out of 4

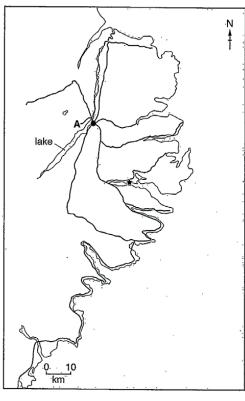
### Example Candidate Response – middle, continued **Examiner Comments** (e) The pie chart shows the percentage electricity consumption for different sectors in Iceland for 2013. Key sector aluminium industry public services ferrosilicon industry residential agricultural and fishing industries (i) Determine the total percentage electricity consumption for all the sectors of industry in 12 This is an incorrect value. No marks are achieved. 100 % [1] Mark for (e)(i) = 0 out of 1 The agricultural and fishing industries have the lowest percentage electricity consumption for the industry sector. Suggest reasons why this information cannot be used to predict the economic importance of these two industries. 13 No valid reasons are given. No This is because marks are achieved. 13 consumption of electricity ( Mark for (e)(ii) = 0 out of 2 a predicting the economic importantes of these industries upuld be a bad rolea and instead add the economic importance of the aluminium also come as it covers a large part.

### **Examiner Comments**

### Example Candidate Response – middle, continued

(f) A company wants to expand the aluminium industry in Iceland by building a new aluminium smelter. The smelter requires a large supply of fresh water and electricity.

The map shows a proposed location, A, for the smelter near the east coast of Iceland.



Key

road

- ★ port
- A proposed location of the smelter
- town

(i) Estimate the distance by road from the port to the proposed location of the smelter.

(ii) Suggest how the new smelter could be supplied with the fresh water it needs.

The fresh water could be supplied through the supplied with the fresh water it needs.

(iii) Explain why an environmental impact assessment is needed before the smelter can be built.

Building a new smelter would require mach?nexies and this would tend to noise and only

pollution soland as there is a town located as

nearby people living there might get affected [2]
by 9t. There is also a lake nearby which might
get contaminated by the dust dust that would

4

This is an incorrect value. No marks are achieved.

Mark for (f)(i) = 0 out of 1

15 This response of 'water pumps from underground' (ground water), is a valid response. One mark is achieved.

Mark for (f)(ii) = 1 out of 1

The response 'noise and air pollution' receives one mark.
The reference to the lake getting contaminated is not awarded credit as it is the same 'idea' as the first answer 'example of how the smelter might affect the local environment'.

Mark for (f)(iii) = 1 out of 2

### Example Candidate Response – middle, continued

### **Examiner Comments**


(iv) The company decided to use a questionnaire to find out people's views on expanding the aluminium industry.

Part of the questionnaire is shown.

	percentage response		
• •	yes	no	do not know
Would you like more employment opportunities in Iceland?	63	. 23	14
2. Are you in favour of iceland becoming a wealthier country?	75	15	10
3. Do you think Iceland should rely mainly on fishing and tourism for its economy?	36	52	12

The company used information from the questionnaire to conclude that people did not object to expanding the aluminium industry in Iceland.

Do you agree with their conclusion? Give reasons for your answer.



the questionnaire.

Suggest two limitations of this sampling method.

andom sampling- & The company could company could

17 The answer that most people agreed they wanted more wealth or employment opportunities achieves one mark.

Mark for (f)(iv) = 1 out of 2

18 This is an incorrect response. No marks are awarded.

Mark for (f)(v) = 0 out of 2

### **Example Candidate Response – middle, continued**

### **Examiner Comments**

(g) Fluorides are gaseous chemicals produced during the smelting of aluminium.

A cattle farmer living near an aluminium smelter is concerned about the level of fluorides in the crops that the cattle eat.

The farmer tests samples of the crops at different distances from the aluminium smelter.

The farmer records the results in a notebook.



sample A was 50m from the smelter and the level of fluoride was 21mg/kg

sample B was 500m = 11 of fluoride

sample C = 5km and the level of fluoride was 9mg/kg

(i) Present the results in a suitable table.



Samples	Distance (m/km)	Level of fluovide (mg/kg)
Sample A	50m	21 mg/kg
Sample B	500 m	11 mg/kg
Sample C	5 km	9 mg/kg

(ii) The permitted safe level of fluorides in crops for cattle is 30 mg/kg.

Is the farmer right to be concerned about the level of fluorides in the crops? Give a reason for your answer.

20

eason for your a					
No, becan	ne the s	amples P	f C whi	chare 50	om 45km
has 21 m	e a lev	el of flo	uvide of	just 114	9 mg/kg-[1]
And s	Sample A	which i	s closest	(50m)	J. )
has 21 m	alka wh	nich is	not close	to 30 mg	hq.

In this response, the table is drawn with column/row headings achieving one mark. However, the candidate uses mixed units in their column headings (m / km) and therefore cannot be awarded credit for units. Three sets of data are recorded in the table – in this case, the mark is awarded as the error is carried forward from their incorrect use of mixed units. Two marks are achieved.

Mark for (g)(i) = 2 out of 3

[3]

20 This response gives the correct reason for saying 'no' by referring to the safe limit in comparison to the actual values. One mark is achieved.

Mark for (g)(ii) = 1 out of 1

Total mark awarded = 17 out of 43

### How the candidate could have improved their answer

- (a)(i) The candidate provided two answers to a three-mark question. Every question should have been read carefully paying attention to the command word, other key words and the mark allocation (shown in square brackets). The command word was 'suggest'; 'reasons' was a key word and there were three marks available. Three ideas were needed for three marks.
- (a)(iii) Credit was not awarded for the comparison to the 65 to 100+ age group as the candidate did not make it clear that the trend in population was decreasing after 65. They attempted to give a reason for the higher population in 15–64; this was not what the question asked for. The candidate may have benefited from underlining the key aspects of the question. There was a glossary of command words in the syllabus which all candidates should have been familiar with.
- (a)(iv) In the second line of the response, the candidate gave a list of factors and did not follow the rubric of the question to 'State two'. In this case, the other factors could have been ignored as they did not contradict the correct answer. Candidates should have avoided giving more than the stated number of responses, as an incorrect answer could have contradicted a previously correct one.
- **(b)(i)** The candidate did not join the plots for temperature using a smooth curve. In this case, the question did not require the candidate to do so. However, as the rest of the graph had a smooth trend line, it would have been good practice to include one.
- **(b)(ii)** Careful reading of the question, including looking at the number of marks, may have helped the candidate to write about three ideas that could have explained why there was limited crop production in Iceland.
- (c)(i) The candidate could have improved their answer by stating that the lack of daylight limits photosynthesis. Careful reading of the question may have helped the candidate to suggest three reasons to access the three marks available.
- (c)(ii) The candidate left the second technique blank. It was advisable to attempt all parts of the question paper as blank spaces could not achieve marks.
- (d)(ii) The candidate did not follow the rubric of the question, as more than the required number of resources was provided. This should have been avoided as an incorrect response may have contradicted a previously correct one.
- (d)(iii) There was no reference to the type of 'toxic gas' released. The reference to fossil fuels taking millions of years to develop showed that the candidate had an idea of non-renewability, but they did not go on to explicitly state this. Careful reading the question, paying attention to the command word and the number of marks available, may have helped the candidate give four reasons.
- (e)(i) The dash markers on the pie chart should have been used to help interpret pie charts such as this.
- (e)(ii) The candidate repeated the information in the stem of the question without adding additional comment.
- (e)(iv) The candidate did not reference the third question in their response.
- (g)(i) The candidate used mixed units in their table. It was poor tabular practice to include the units in each cell. Units should have been in the column headings and all data values should have had the same unit and, if necessary, the data should have been converted to account for this. In this case, 5 km should have been converted to 5000 m.

# **Example Candidate Response – low Examiner Comments** world map showing the location of Iceland Iceland Tropic of Cancer Equator Tropic of Capricorn map of Iceland Arctic Circle Reykjavík North Atlantic 0\_20 km Ocean Key capital city road airport glacier

# Area of Iceland: 103000km² Population: 335878 (in 2017) Children per woman: 2.01 Life expectancy: 83 years Currency: Icelandic Krona (108.45 ISK = 1 USD) Language: Icelandic Climate of Iceland: temperate, moderated by North Atlantic current, cold, windy winters; damp, cool summers Terrain of Iceland: mostly volcanic plateau with some mountain peaks, volcanoes, glaciers, coastal bays Main exports of Iceland: fish and fish products, aluminium and ferrosilicon Iceland is an island in the North Atlantic Ocean. 80% of the island is uninhabited. Half of the population are locafed in the capital city, with smaller towns along the coast. The economy depends heavily on fishing. Since 2010, tourism has become the main economic growth area for the Island, with the number of tourists each year reaching 4.5 times the Icelandic population. The island makes use of geothermal and hydro-electric power, which are available in large quantities.

# **Example Candidate Response – low, continued Examiner Comments** 1 (a) The map shows how some of the land in Iceland is used. 0 20 Key land use arable agriculture pastoral agriculture permanent ice and snow unused land fishing port and processing centre capital city town road airport (i) Use the map to suggest reasons why 80% of the island is uninhabited. 1 The answer is not specific That is because Most of axea of The Gland enough to gain credit, as there is is unsue able volcanic or geologically softive no reference to the central area being unusable or covered with snow. No marks are achieved. Mark for (a)(i) = 0 out of 3

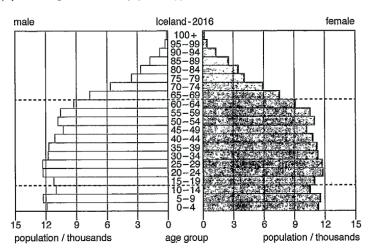
### **Examiner Comments**

(ii) Estimate the population of the capital city of Iceland.

2

30,000 People [1]

(iii) The diagram shows the population pyramid for Iceland in 2016.



Describe the age distribution of Iceland's population in 2016.

The popularetion of ice Land in 2016 is Not ageing but is young but is concluded from The graph

The Shows rate to a hage Portion of the populion

is blow 66 years ald

(iv) The population of Iceland is expected to increase. Migration into the country is one reason for this.

State two factors affecting migration.

4

1 The petitient etmos phero
2 The ouglibity of Jebs [2]

2 This is an incorrect estimate.

No marks are achieved.

Mark for (a)(ii) = 0 out of 1

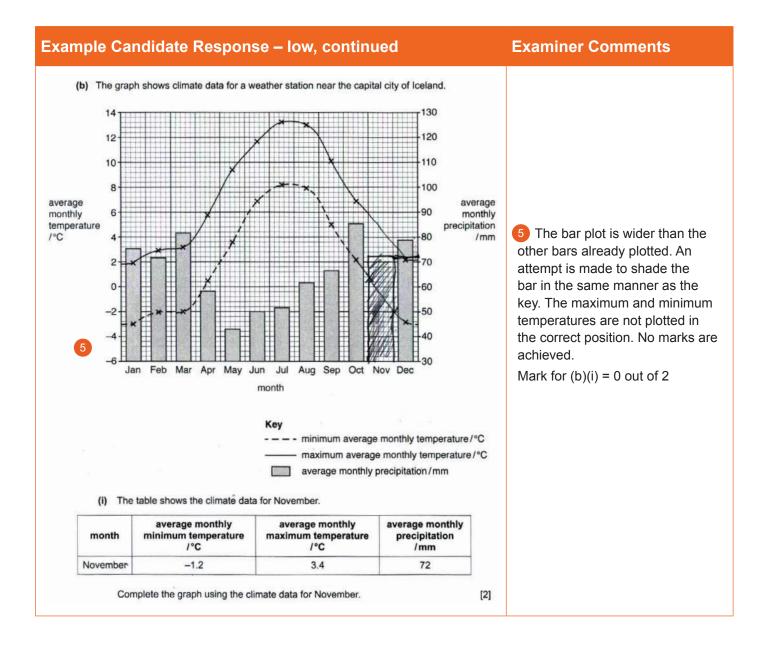
3 The candidate correctly observes that the population is young. Credit is also awarded for the idea that most of the population is below 65.

Two marks are achieved.

Mark for (a)(ii) = 2 out of 3

4 The answer 'political atmosphere' is not on the mark scheme but is a creditworthy response. The answer 'jobs' (employment) is correct. Two marks are awarded.

Mark for (a)(iv) = 2 out of 2



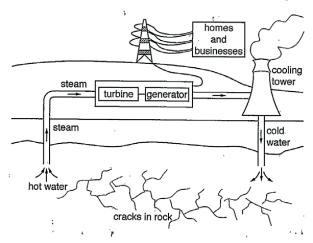
Exam	ple	Candidate Response – low, continued	<b>Examiner Comments</b>
6	(ii) -	Using information from the graph, explain why there is limited crop production in Iceland.  The limited crop production is caused by  The cold climet which is not subside  for many crops	6 The cold climate (temperature) is one valid answer. One mark is achieved.  Mark for (b)(ii) = 1 out of 3
(c)	Icel	and imports a large number of bananas each year.	
	ligh 2 ye	s possible to grow bananas in greenhouses in Iceland. The greenhouses need artificial ting because there are only 5 hours of daylight during the winter months. It takes 1.5 to ears to produce a crop from each banana plant in Iceland compared with a few months in ical countries.	
7	(i)	Suggest reasons why Iceland does not export bananas to other countries to sell.  That is because bananas are hard to grow  in Iceland and That regime alot at energy.  To Produce Lacorp Then ice lain is all	7 The candidate is correct that bananas require a lot of energy to grow, (greenhouses need a large amount of energy). One mark is achieved.
		reddy in probing the Therm	Mark for (c)(i) = 1 out of 3
	(ii)	A controlled environment, such as a greenhouse, is one way to increase agricultural yields.	
8		Describe two other techniques to improve agricultural yields.  1 Improving Sail Feefilily	8 No creditworthy response has been recorded here. No marks are achieved.
		2 albering the soil pH values. [2]	Mark for (c)(ii) = 0 out of 2

### **Example Candidate Response – low, continued**

### **Examiner Comments**

(d) Geothermal power is used to heat greenhouses and to generate electricity in Iceland.

The diagram shows how geothermally heated ground water is used to generate electricity.



(i) Use the diagram to describe how geothermally heated ground water is used to generate electricity.

first Cold water is pumbed onto it crack in The Nock The The water get heald There The healt steam is Pumed up in To generator Turbis with Spans The genrales doctor a corage, The genrales doctor in the Then the stem is moved in to acting tower.

.....[4]

(ii) Geothermal power is a renewable energy resource.

(iii) Using geothermal power for electricity generation is less harmful to the environment than using fossil fuels.'

To what extent do you agree with this statement? Give reasons for your answer.

extent, because The geo thermal energy products Little To NO green house gases and IS loss on vormatala while burning for itself bode products a lot of green house gases

do argree To Thet sile ment to a high

9 The candidate correctly identifies that cold water is pumped into rock, the water gets heated in the cracks and turned into steam for three marks.

Mark for (d)(i) = 3 out of 4

6

10 'Hydroelectric' is a correct response. One mark is achieved.

Mark for (d)(ii) = 1 out of 1

11 The candidate writes that they agree because there are no greenhouse gases produced. One mark is achieved.

Mark for (d)(iii) = 1 out of 4

# **Example Candidate Response – low, continued Examiner Comments** (e) The pie chart shows the percentage electricity consumption for different sectors in Iceland for 2013. Key sector aluminium industry public services ferrosilicon industry z residential agricultural and fishing industries NO Determine the total percentage electricity consumption for all the sectors of industry in 12 This is an incorrect value. No 78+9+3= Z marks are achieved. 92 [1] Mark for (e)(i) = 0 out of 1 The agricultural and fishing industries have the lowest percentage electricity consumption for the industry sector. Suggest reasons why this information cannot be used to predict the economic importance 13 No creditworthy response. No That is because The clerky consumption has no mark is achieved. CO Velation To Importance at The sector or serters Mark for (e)(ii) = 0 out of 2

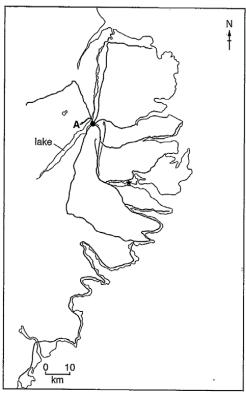
3

# **Example Candidate Response – low, continued**

#### **Examiner Comments**

(f) A company wants to expand the aluminium industry in Iceland by building a new aluminium smelter. The smelter requires a large supply of fresh water and electricity.

The map shows a proposed location,  $\mathbf{A}_{\!\scriptscriptstyle 1}$  for the smelter near the east coast of Iceland.



Key

\_\_\_ road

- ★ port
- A proposed location of the smelter
- town

14

(i) Estimate the distance by road from the port to the proposed location of the smelter.

30 km [1]
-----------

(ii) Suggest how the new smelter could be supplied with the fresh water it needs.

They	Ceen	yes	lev.	.frsm.	··Tie.	lect	o.x	Filler	
sea 1	wale	N	•••••						[1]

iii) Explain why an environmental impact assessment is needed before the smelter can be

Ct 15 To	Know	how much at an im pack it would
		En voltmen
	777	

1

6

14 No marks are achieved as the value is outside the accepted range of 32–38.

Mark for (f)(i) = 0 out of 1

15 The reference to the lake, although spelled incorrectly, is credited. One mark is achieved.

Mark for (f)(ii) = 1 out of 1

16 One mark is achieved for stating that assessment is needed in order to 'know the impact on the environment'.

Mark for (f)(iii) = 1 out of 2

# **Example Candidate Response – low, continued**

#### **Examiner Comments**


The company decided to use a questionnaire to find out people's views on expanding the aluminium industry.

Part of the questionnaire is shown.

	percentage response		
•	yes	no	do not know
Would you like more employment opportunities in Iceland?	1 63	23	, 14
2. Are you in favour of Iceland becoming a wealthier country?	75	15	10
Do you think Iceland should rely mainly on fishing and tourism for its economy?	36	52	12

The company used information from the questionnaire to conclude that people did not object to expanding the aluminium industry in Iceland.

Do you agree with their conclusion? Give reasons for your answer.



The company selected people who work in the aluminium industry in Iceland to complete the questionnaire.

Suggest two limitations of this sampling method.
1 The range of dilivary
<i>,</i>
2 Mis No alway sowered housely

17 The candidate has not directly addressed the question and simply repeats information already supplied in the question.

Mark for (f)(iv) = 0 out of 2

[2]

18 No creditworthy suggestion is supplied. No marks are achieved. Mark for (f)(v) = 0 out of 2

#### Example Candidate Response - low, continued **Examiner Comments** (g) Fluorides are gaseous chemicals produced during the smelting of aluminium. A cattle farmer living near an aluminium smelter is concerned about the level of fluorides in the crops that the cattle eat. The farmer tests samples of the crops at different distances from the aluminium smelter. The farmer records the results in a notebook. sample A was 50m from the smelter and the level of fluoride was 21 mg/kg sample B was 500 m = 11 of fluoride sample C = 5km and the level of fluoride was 9 mg/kg 19 The table is drawn with column and row headings for one mark. (i) Present the results in a suitable table. con contration at floride No credit is awarded for units as two different sets of units are 2 Imglirg used for distance. Only m or km should be used. The candidate is awarded credit for three sets of data, even although the 5 km is not converted into metres. This mark is awarded as an error carried forward from the incorrect Sample C use of mixed units. The candidate has already been assessed on their use of units. Two marks are achieved. Mark for (g)(i) = 2 out of 3 20 The candidate makes an (ii) The permitted safe level of fluorides in crops for cattle is 30 mg/kg. incorrect conclusion. No marks Is the farmer right to be concerned about the level of fluorides in the crops? Give a are achieved. reason for your answer. because some times The level at flactide Mark for (g)(ii) = 0 out of 1 Total mark awarded = [Total: 43] 15 out of 43

## How the candidate could have improved their answer

- (a)(iii) The candidate did not make three separate comments on the age distribution and was not guided by the mark allocation of three. Looking carefully at the mark allocation (shown in square brackets) and the answer space provided should have ensured candidates accessed all the marks available for a question.
- **(b)(i)** The candidate needed more practice in graphical skills. The bar plot should have been the same width as the other bars and the shading should have matched the key. A sharp pencil and ruler should have been used to draw bars.
- **(b)(ii)** The candidate only gave one explanation to a three-mark question.
- (c)(i) The candidate was awarded credit for their reference to 'requiring a lot of energy', but the response would have been stronger if they had included a reason for this, for example, 'greenhouses require a lot of energy'.
- (c)(ii) The response did not include a description of 'how' to improve soil fertility or pH values. The candidate may have benefited if they had underlined key aspects of the questions to help focus their response to answering the question.
- (d)(i) The candidate narrowly missed out on the final mark as they did not refer to the turbine or generator.
- (d)(iii) Only one reason was offered to this four-mark question. By reading the question, looking at the space available and the mark allocation, the candidate might have realised that a more detailed answer was required to access the four marks available.
- **(e)(ii)** The candidate repeated the information in the question without adding further comment; this approach rarely achieves credit.
- (f)(ii) The candidate misspelt lake.
- **(f)(iii)** The response would have been clearer by including more specific, named safeguards such as monitoring waste or emissions.
- **(f)(v)** Candidates found this a challenging question and in general, sampling methods and their limitations were not well known.
- (g)(i) The candidate used mixed units in their table. It was poor tabular practice to include the units in each cell. Units should have been in the column headings and all data values should have had the same unit and, if necessary, the data should have been converted to account for this. In this case, 5 km should have been converted to 5000 m.

# Common mistakes candidates made in this question

- (a)(i) Low achieving responses simply stated that people lived near the coast but did not give a reason for this.
- (a)(iii) A list of population for multiple bars without relating this to the overall population distribution was not enough for credit at this level.
- (a)(iv) It was not enough to state 'push and pull' factors without qualifying with examples.
- **(b)(i)** Many candidates were not confident in their graph plotting skills. The bar was often not the same width as the other bars and was not shaded to match the existing bars. The values for temperature were often incorrectly plotted.
- (c)(ii) There were a number of responses that gave more than the two techniques required by the question. This should have been avoided as candidates could have contradicted a previously correct answer.
- (d)(i) The conversion of hot water from the cracks in the rocks into steam was poorly described.
- (e)(ii) Many responses only repeated the question.
- **(f)(i)** Candidates appeared to be unfamiliar with using a scale to determine actual distances.
- **(f)(ii)** Some candidates suggested the ocean but as the question asked for freshwater, it was necessary to state that the water was desalinated in order to be awarded credit for this approach.
- **(f)(iv)** A significant number of responses did not follow the instruction in the question to give reasons. Simply agreeing or disagreeing with a point of view was not enough at this level. Reasons or explanations were the areas candidates should have focused on in their answer.
- **(f)(v)** It was rare to see responses that used the syllabus terminology of random and systematic sampling in a correct and meaningful way.
- (g)(i) A common error was to include 5 km without converting this to 5000m. Often units were either missing or included in every cell of the table.
- (g)(ii) Some candidates did not appear confident drawing a conclusion from the numerical data. Equal numbers of candidates thought the levels were unsafe as those that correctly explained they were safe as they were below the safe level of 30 mg/kg.
- Some candidates were not confident interpreting data to reach a conclusion; this was seen in both the Assessment Objective 2 (Information handling and analysis) data-type questions and the Assessment Objective 3 (Investigation skills and making judgements) 'drawing conclusions/suggest' type questions.

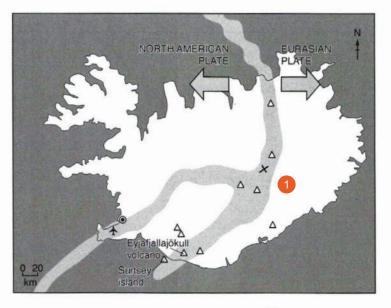
# **Question 2**

## Example Candidate Response - high

#### **Examiner Comments**

2 (a) Iceland is situated on the Mid-Atlantic Ridge plate boundary. The two plates, the North American plate and the Eurasian plate, are slowly moving apart. This means Iceland becomes bigger every year, as the plates move apart and magma fills the middle of the island.

The map shows the plates, the Mid-Atlantic Ridge and the location of Iceland's major volcanoes.



1 The X is clearly marked on the mid-Atlantic ridge. One mark is achieved.

Mark for (a)(i) = 1 out of 1

Key

capital city

★ airport

△ major volcano

Mid-Atlantic Ridge

(i) Mark with an X on the map where the youngest rocks are located on Iceland. [1]

(ii) State the type of plate boundary that occurs in Iceland.

constructive/divergent [1]

(iii) Use the map to describe the distribution of major volcanoes in Iceland.

major valcanoes are generally on the ridge or at was most 20 km away from it. The grand the mast of them are located at the south part of iseland, nearby where the ridge meets the ocean. [2]

2 'Constructive' is correct for one mark.

Mark for (a)(ii) = 1 out of 1

3 The candidate receives two marks for identifying 'on the ridge' and 'most in south'.

Mark for (a)(iii) = 2 out of 2

## Example Candidate Response - high, continued

(b) Surtsey island is an island nature reserve off the southern coast of Iceland.

The island and coastline are protected from the impact of humans by a marine buffer zone. No one is allowed onto the island and boats are not allowed to enter the marine buffer zone.

Suggest **two** reasons why the marine buffer zone might **not** be enough to protect Surtsey island from the impact of humans.

1 The cirpost 18114 too for (~20 km) away from the island, bence alones are flying by it all the time, emitting hamful gales

2. There are loss of volconoes readby which attract tourists which

brings in human activity (wing cars, burning loss in fels) ready that is (and and all of these activities exist more harmful gases that will travel to the island via wind [2]

(c) In April 2010, Eyjafjallajökuil volcano erupted in the south of Iceland. The eruption continued for 6 weeks.

A large ash cloud spread across Iceland, the Atlantic Ocean and the European mainland. The ash cloud disrupted air traffic all around the world and approximately 100 000 flights were cancelled.

The ash fall caused considerable damage to farmland used for crops and grazing animals.

The volcano is under a glacier and the eruption caused rapid melting of snow and ice. This resulted in flooding of river valleys, which also damaged farmland.

(i) Discuss how this volcanic eruption affected Iceland.

The metring of the snow and ice hould's flooded nearby areas, damaged property and ruined land for agricultus by depleting it some from nutrients. The volcanic debits would've put lives at risk and also demograp property.

Exercise Disease would'be been spread if the metted stow with the metted stow and areases like chalera could'be been spread it the metted stow where got contaminated are storied and also demograped like chalera could'be been spread tennamically (celand would'be too force the issue of repairing all the damaged [4] Property of less crops are the would'be been sold.

The damage to farms could have caused famine which would've affected the people of Icaland regalively.

#### **Examiner Comments**

- The candidate uses underlining to help them identify the key requirements of the question. This often helps candidates answer the question that has been set, rather than writing about something else. It is useful to be familiar with the glossary of command words that is provided in the syllabus.
- The candidate correctly identifies air pollution from planes as an impact caused by humans. The impact of volcanoes is not a human impact and so cannot be credited. One mark is achieved. Mark for (b) = 1 out of 2

6 Although not on the mark scheme, a named disease (cholera) that has been brought about by flooding is creditworthy. Damaged property is another valid effect, as is the loss of income for farmers (less crops sold) and famine (lack of food). Four marks are achieved.

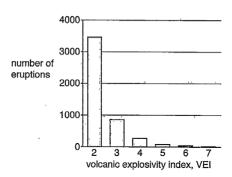
Mark for (c)(i) = 4 out of 4

# Example Candidate Response – high, continued

#### **Examiner Comments**

The volcanic explosivity index, VEI, is a measure of the explosiveness of volcanic eruptions. A VEI value of 0 is the least explosive and a VEI value of 8 is the most

The graph shows the VEI value for some eruptions around the world.



Describe what the graph shows about these volcanic eruptions.

most tolcare uptions have a VEL of 2 (around 8500) . However less than 1000 have a VEI of 3. The bygolde Higher VEIs are Less Common.

The statement that most eruptions have a VEI 2 is correct for one mark. The statement that around 3500 / less than 1000 have VEI 3 (quoted data) is also correct for a second mark. Two marks are awarded.

Mark for (c)(ii) = 2 out of 2

# **Example Candidate Response – high, continued**

#### **Examiner Comments**

(iii) The table compares two volcanic eruptions, in 2010.

volcanic eruption	Α	B.	
country	Indonesia	iceland	
location	Mount Merapi	Eyjafjallajökull	
number of deaths	353	. 0	
VEI value	4	4	
economic status of country	LEDC	MEDC	

Suggest reasons why the number of deaths from the Mount Merapi eruption was higher than the Eyjafjallajökull eruption.

There are good opportunities for employment within the faelds of tourism (tourguirdes, notel officials). The volconic ash delivers nutrionts to familials and enriches the soils It is probably eneap to live by an adire volcano as the surrounding places are generally nural and the surrounding places are generally nural and the surrounding there is ne a high demand on houses tearbu[3]

The candidate provides four valid reasons as requested.

Marks are gained by stating that in Indonesia: there is less management before the eruption (i.e. the idea of no disaster plan); more people lived closer to the volcano; the eruption was unexpected (no monitoring); health officers were not as educated (on what to do during an eruption). All four marks are achieved

Mark for (c)(iii) = 4 out of 4

The two reasons supplied; employment and the delivery of nutrients to farmland are both creditworthy. Two marks are achieved.

Mark for (c)(iv) = 2 out of 3

Total mark awarded = 17 out of 19

# How the candidate could have improved their answer

making it even cheaper

(a)(ii) The candidate gave two responses for this one-mark answer. In this case, both answers were correct but it
was advisable to avoid giving a list of answers as an incorrect response could have directly contradicted a correct
one.

∏otal: 191

- (b) The candidate was correct, that emissions from volcanoes would have entered the buffer zone, but as this was
  not a human impact, their response could not be credited. It was important that candidates answered the question
  that had been set.
- (c)(iv) The candidate gave two creditworthy responses to a three-mark question.

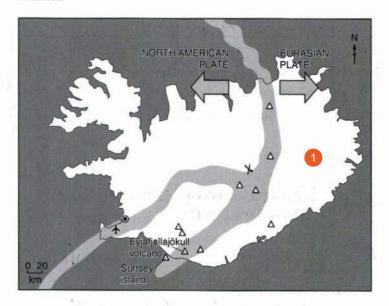
9

# **Example Candidate Response – middle**

#### **Examiner Comments**

2 (a) Iceland is situated on the Mid-Atlantic Ridge plate boundary. The two plates, the North American plate and the Eurasian plate, are slowly moving apart. This means Iceland becomes bigger every year, as the plates move apart and magma fills the middle of the island.

The map shows the plates, the Mid-Atlantic Ridge and the location of Iceland's major volcanoes.



1 The candidate's X just touches the mid-Atlantic ridge to gain a credit. One mark is achieved.

Mark for (a)(i) = 1 out of 1

•

capital city

★ airport

△ major volcano

Mid-Atlantic Ridge

(i) Mark with an X on the map where the youngest rocks are located on Iceland. [1]

(ii) State the type of plate boundary that occurs in Iceland.

Diverging [1]

(iii) Use the map to describe the distribution of major volcanoes in Iceland.

Major volcanoes located near and on the Mid-Atlantic Ridge Mainly located in the South-West and Month-West 2 The syllabus term is 'constructive' but 'diverging' is also an acceptable term. One mark is achieved.

Mark for (a)(ii) = 1 out of 1

The candidate successfully identifies that volcanoes are located on the mid-Atlantic ridge. However, the reference to the north-west is incorrect. One mark is achieved.

Mark for (a)(iii) = 1 out of 2

# Example Candidate Response - middle, continued

#### **Examiner Comments**

(b) Surtsey island is an island nature reserve off the southern coast of Iceland.

The island and coastline are protected from the impact of humans by a marine buffer zone. No one is allowed onto the island and boats are not allowed to enter the marine buffer zone.

Suggest **two** reasons why the marine buffer zone might **not** be enough to protect Surtsey island from the impact of humans.

1 A record ment be kept and it must make sure Illegaly boats may enter if record not.
2 The Marine buffer zone is not strictly followed.

(c) In April 2010, Eyjafjallajökull volcano erupted in the south of Iceland. The eruption continued for 6 weeks.

A large ash cloud spread across Iceland, the Atlantic Ocean and the European mainland. The ash cloud disrupted air traffic all around the world and approximately 100 000 flights were cancelled.

The ash fall caused considerable damage to farmland used for crops and grazing animals.

The volcano is under a glacier and the eruption caused rapid melting of snow and ice. This resulted in flooding of river valleys, which also damaged farmland.

(i) Discuss how this volcanic eruption affected Iceland.

The eruption affected the economy and affected the possession and lives.

Eruption caused flights to cancel and agriculture, crops were distroyed this caused the decline in economy of Iceland. The eruption caused melting of sta glaciers and increase in water but that leading to floods. [4] flooding affected peoples lives and agriculture

The response 'illegal boats may enter' (i.e. that people ignore the rules) is correct. The second reason is a repeat, with different wording, of the candidate's first reason. One mark is achieved.

Mark for (b) = 1 out of 2

The candidate provides two reasons: one is the effect on the economy due to cancelled flights. Credit is also given for the implied effect of flooding on the livelihood of farmers. Two marks are achieved.

Mark for (c)(i) = 2 out of 4

# Example Candidate Response - middle, continued **Examiner Comments** (ii) The volcanic explosivity index, VEI, is a measure of the explosiveness of volcanic eruptions. A VEI value of 0 is the least explosive and a VEI value of 8 is the most explosive. The graph shows the VEI value for some eruptions around the world. 4000 3000 number of eruptions 2000 1000 volcanic explosivity index, VEI Describe what the graph shows about these volcanic eruptions. 6 The candidate correctly identifies that there are fewer volcanoes with high VEI for one mark. Mark for (c)(ii) = 1 out of 2

#### Example Candidate Response – middle, continued **Examiner Comments** (iii) The table compares two volcanic eruptions, in 2010. В Α volcanic eruption country Indonesia Iceland Mount Merapi ·Eyjafjallajökull location number of deaths 353 0 ⋰. 4 4 VEI value economic status of country LEDC MEDC -Suggest reasons why the number of deaths from the Mount Merapi eruption was higher than the Eyjafjallajökull eruption. wo U The candidate correctly identifies that in Iceland the volcano is located 'where no one lived' unlike that in Indonesia for one mark. Mark for (c)(iii) = 1 out of 4 (iv) Suggest reasons why people live near active volcanoes, even though they know the volcano may erupt again. People may own ost of the extraction 8 One reason is given, 'more minerals'. The reference to jobs is not qualified. One mark is achieved. Mark for (c)(iv) = 1 out of 3 is employed better than other jobs unskilled jobs [Total: 19] Total mark awarded = 9 out of 19

## How the candidate could have improved their answer

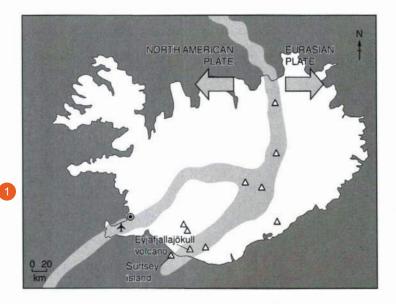
- (a)(i) The X was only just touching the mid-Atlantic ridge. To ensure clarity, all of the X should have been within the shaded area.
- **(b)** The candidate gave a second reason which was a repeat of their first point, with slightly different wording. This could not be credited.
- (c)(i) The candidate gave two valid answers to a four-mark question. They repeated some of the text from the question without adding any additional detail. This approach was unlikely to achieve credit.
- (c)(ii) The candidate was only able to be awarded one mark as their second response was the reverse argument of their first. In order to improve, an independent comment was needed, e.g. there is no VEI 8.
- (c)(iii) The candidate only provided one reason for a four-mark question asking for reasons.

## Example Candidate Response – low

#### **Examiner Comments**

2 (a) Iceland is situated on the Mid-Atlantic Ridge plate boundary. The two plates, the North American plate and the Eurasian plate, are slowly moving apart. This means Iceland becomes bigger every year, as the plates move apart and magma fills the middle of the island.

The map shows the plates, the Mid-Atlantic Ridge and the location of Iceland's major volcanoes.



The candidate has left this question blank. No marks are awarded.

Mark for (a)(i) = 0 out of 1

Key

capital city

airport

major volcano

Mid-Atlantic Ridge

[1]

(i) Mark with an X on the map where the youngest rocks are located on Iceland.

(ii) State the type of plate boundary that occurs in Iceland.

(iii) Use the map to describe the distribution of major volcanoes in Iceland.

the volcanos are on the mid-attacks

2 Constructive is the syllabus term but divergent is also correct. One mark is achieved.

Mark for (a)(ii) = 1 out of 1

3 The candidate correctly identifies that most volcanoes are on the mid-Atlantic ridge. One mark is achieved.

Mark for (a)(iii) = 1 out of 2

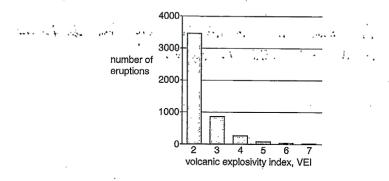
Exan	ıρ	le Candidate Response – Iow, continued	<b>Examiner Comments</b>
4	(þ)	Surtsey island is an island nature reserve off the southern coast of Iceland.  The island and coastline are protected from the impact of humans by a marine buffer zone. No one is allowed onto the island and boats are not allowed to enter the marine buffer zone.  Suggest two reasons why the marine buffer zone might not be enough to protect Surtsey island from the impact of humans.  1 The Island is to not far away from the Ecclard  So it could still be impatted.	4 The response is not creditworthy. No marks are awarded.  Mark for (b) = 0 out of 2
	į	In April 2010, Eyjafjallajökull volcano erupted in the south of Iceland. The eruption continued for 6 weeks.  A large ash cloud spread across Iceland, the Atlantic Ocean and the European mainland. The ash cloud disrupted air traffic all around the world and approximately 100 000 flights were cancelled.  The ash fall caused considerable damage to farmland used for crops and grazing animals.  The volcano is under a glacier and the eruption caused rapid melting of snow and ice. This resulted in flooding of river valleys, which also damaged farmland.  (i) Discuss how this volcanic eruption affected Iceland.  The usicana eruption each hart Tel Telands  economy as alot of flights were cancelled and alot of damage was dealt to the lermlands used for crops and animal grazing.  The environment around Tecland was also timpseted by the melting of glaciers.	5 The candidate copies information provided in the question without adding any extra comment. The response receives no credit.  Mark for (c)(i) = 0 out of 4

# **Examiner Comments**


(ii) The volcanic explosivity index, VEI, is a measure of the explosiveness of volcanic eruptions. A VEI value of 0 is the least explosive and a VEI value of 8 is the most explosive.

The graph shows the VEI value for some eruptions around the world.

Example Candidate Response – low, continued



Describe what the graph shows about these volcanic eruptions.



6 The candidate identifies that most eruptions are VEI 2 and that it is rare for volcanoes to erupt with a high VEI. Two marks are awarded.

Mark for (c)(ii) = 2 out of 2

Example C	andidate Respons	e – Iow, cor	ntinued	Examiner Comments
(iii)	The table compares two volcanic	eruptions, in 2010.		
	volcanic eruption	Α	В	
	country	Indonesia	Iceland	
P(a)	location	Mount Merapi	. Eyjafjallajökull	
17 44,	number of deaths	353	0	
• • •	VEI value	4 ''	4	
	economic status of country	LEDC	MEDC	
7	Suggest reasons why the number than the Eyjafjallajöküll eruption.  Mount merapi 's e  where they have deal with a value have a much to include Icelana	reption we not only icanic eruption higher popu	s in a LEDC Less resources to n, but they also lation density comp	The candidate correctly observes that the volcano in Indonesia was near a higher population density. This achieves one mark.  Mark for (c)(iii) = 1 out of 4
(iv)	Suggest reasons why people living hear a to	cano i's da	ngerous but the ing are actually listing and actually listing and actually listing agricult	Although not directly on the mark scheme, it is valid to suggest as a reason that the chances of an eruption are low – this is given credit. Fertile soil is another valid

## How the candidate could have improved their answer

- (a)(i) The candidate did not attempt this question. It was possible they skipped over the question, as there was no response line. The requirement for this question was to mark the diagram with an X.
- (a)(iii) The reference to 'edge' was not specific enough at this level. A north arrow was provided on the diagram and the candidate should have used the terms north, south, east or west, or coastline in their response.
- **(b)** The response provided was not a reason why the island might not be protected by the marine buffer zone from the impact of humans. The candidate may have benefited from underlining key aspects of the question to help focus their answer. In this case, the candidate had only attempted one reason, when two were asked for.
- (c)(iii) The response the candidate gave was correct. However, the question was a four-mark question and required four separate reasons.
- (c)(iv) Only two responses were given to this three-mark question.

## Common mistakes candidates made in this question

- (a)(i) This was often left blank; suggesting that some candidates did not read the question carefully enough and did not appreciate an answer was required on the map.
- (a)(iii) It was common to see vague directions such as 'in the middle', 'right', 'left', 'up' and 'down'.
- (c)(i) Weaker answers were a direct copy of the text in the question. These candidates did not add any additional comment or interpretation.

# **Question 3**

E>	am	ple	Candidate Response – high	Examiner Comments
3	(a)	The	ere are very few trees or forests in Iceland as a result of deforestation.	
		(i)	One impact of deforestation is climate change.	
			Explain how forests are involved in both carbon capture and carbon storage.	
	1		carbon capture A grawing back takes in max carbondis xi as	1 The candidate gives two explanations: the fact that growing
				forests capture carbon and that
			Therefore H S a Larbon Capters.	a 'mature forest is a carbon
		,	carbon storage	store'. Both marks are awarded.
			hr. pna.102ynthesisandt.lk22.estre5200e2000	Mark for (a)(i) = 2 out of 2
			xezplxation50ltl2lacax.b.oolarage	2 The candidate provides two
		(ii)	, Deforestation may lead to soil erosion.	valid human activities: overgrazing and over cultivation for two marks.
		١٠٠٠/ .	State two other human activities that can lead to soil erosion.	Mark for (a)(ii) = 2 out of 2
	2		1Dvergrazing	Wark for (a)(ii) 2 out of 2
			2 Over CULTINATION	3 One impact given by the
			[2]	candidate is that animals are unable to graze. This achieves
		(iii)	Describe the impacts of soil erosion.	one mark. However, the other
		.,	Soil washed deun by xain and blean	impact describes: 'rivers become
			by wind. Farming Lannot be done	polluted' is not specific enough as there is no mention of the silting
			and animals are unable to grazi.	of rivers or leaching of the soil.
	3		Bivers and Streams can become possure	The suggestion of 'air pollution'
				is not creditworthy. One mark is achieved.
				Mark for (a)(iii) = 1 out of 3

# Example Candidate Response – high, continued

#### **Examiner Comments**

(b) The Alaskan lupine plant was introduced into Iceland in the 1960s.

The fact sheet shows some information about the Alaskan lupine plant.

#### Fact sheet about the Alaskan lupine plant

The Alaskan lupine plant grows well in Iceland's cold climate.



It has a wide-spreading root structure. The Alaskan lupine plant puts nitrogen compounds back into the soil.

The Alaskan lupine is planted in areas where soil erosion has occurred.

It is used by some people for making a herbal drink to use as medicine.

The Alaskan lupine plant grows 40 to 60 cm high and has a spread of 25 to 30 cm wide. The tall lupines create a shady canopy over shorter native plants (plants that grow naturally in Iceland).

The Alaskan lupine plant has a bitter taste compared to many native plants and is not eaten by sheep and goats. They prefer to graze on the sweeter tasting native plants.

Explain the benefits and possible negative impacts of introducing the Alaskan lupine plant to Iceland.

the benefits die it's tan reason wind soil to
exercot exession. Nimegeo compounds it iso provide
me.dicinal bene.b.tsThe tall lupines can decrease
amount.otsunii.gmtteachighh.l.Sheete.Kp.lantssSheeps
de ctarly reath darks who have be well blue so they
Source at age God.
[4

The candidate provides two benefits: the lupine plants will bind soil and add nitrogen to the soil which is then used by other plants. Two negative impacts are also identified: lupine plants can decrease the available sunlight for shorter plants and sheep and goats need another source of food. Four marks are awarded. Mark for (b) = 4 out of 4

56

Exam	ple	e Candidate Response – high, continued	<b>Examiner Comments</b>
(c)	(i)	A student wants to estimate the population of Alaskan lupine plants in a field.	
		The student has:  • a 50 m length of string • small wooden markers • a tape measure • notebook and pencil.	The candidate left out the necessary details in their description of the method and the word transect is not used.
5		Describe how the student could use this equipment to estimate the population of Alaskan lupine plants in the field.	The string should be in a straight line, the plants along the transect should be counted, the results
			recorded in a table and the transect repeated. No marks are
		the width at some trees. Maxis the tree recorded	awarded. Mark for (c)(i) = 0 out of 3
		wing manden marker lalentale an average for	Mark for (C)(i) = 0 out of 3
		number.of.treeln.a.smail.areain.your.note.bus.k	6 A mark is achieved for each of
	(ii)	Abiotic factors affect the growth of Alaskan lupine plants.	these answers. Two marks are achieved.
	7	State <b>two</b> abiotic factors the student could measure during the investigation.	Mark for (c)(ii) = 2 out of 2
6		1 Suntight Temperature	7 Here, the response provided
		2	is not creditworthy because the reference to using quadrats and
	(iii)	Suggest how the student could estimate the <b>total</b> number of Alaskan lupine plants in Iceland.	transects does not give details about 'how' the total number of
		Use quadrats and separate tegion decording.	lupines could be estimated. No
7		to ACEOBLAZ aboundant, Cacomman, etc.) Rorther	marks are awarded.
		transless can estimate the pumper at Plants in	Mark for (c)(iii) = 0 out of 2
		<u>ezen region</u>	Total mark awarded =
		[Total: 18]	11 out of 18

# How the candidate could have improved their answer

- (a)(iii) The candidate did not give enough detail in their second and third impacts. These could have been improved by stating how rivers become polluted e.g. by silting or leaching of nutrients. The 'farming cannot be done' could have been improved with reference to plants not growing and/or food shortages.
- (c)(i) Many candidates were not confident in the description and use of a transect line or a quadrat. Candidates who had practical, hands-on experience with how both were used in investigations were likely to have produced better answers to this type of question. Getting the order correct was important when writing about using equipment in investigations.
- (c)(iii) The candidate needed to suggest that the number of lupine plants per unit area should have been multiplied by the area of Iceland, rather than discuss the use of quadrats or transects.

## Example Candidate Response – middle **Examiner Comments** 3 (a) There are very few trees or forests in Iceland as a result of deforestation. (i) One impact of deforestation is climate change. Explain how forests are involved in both carbon capture and carbon storage. 1 The reference to carbon Carbon dioxide In dioxide in photosynthesis achieves one mark. There is no mention of mature forests or older trees storing carbon for the second mark. One mark is achieved. Mark for (a)(i) = 1 out of 2 (ii) Deforestation may lead to soil erosion. State two other human activities that can lead to soil erosion. Overgrazing is a valid response gaining one mark. Flooding is not a creditworthy answer. Mark for (a)(ii) = 1 out of 2 (iii) Describe the impacts of soil erosion. Soil erasion can potentially result in lose of life The 'loss of fertile soil' response gains a mark. The farming which can candidate suggests that flora would die out, this is creditworthy as a reference to loss of biodiversity. Two marks are achieved. Mark for (a)(iii) = 2 out of 3

## **Example Candidate Response – middle, continued**

#### **Examiner Comments**

(b) The Alaskan lupine plant was introduced into Iceland in the 1960s.

The fact sheet shows some information about the Alaskan lupine plant.

#### Fact sheet about the Alaskan lupine plant

The Alaskan lupine plant grows well in Iceland's cold climate.



It has a wide-spreading root structure. The Alaskan lupine plant puts nitrogen compounds back into the soil.

The Alaskan lupine is planted in areas where soil erosion has occurred.

It is used by some people for making a herbal drink to use as medicine.

The Alaskan lupine plant grows 40 to 60 cm high and has a spread of 25 to 30 cm wide. The tall lupines create a shady canopy over shorter native plants (plants that grow naturally in Iceland).

The Alaskan lupine plant has a bitter taste compared to many native plants and is not eaten by sheep and goats. They prefer to graze on the sweeter tasting native plants.

Explain the benefits and possible negative impacts of introducing the Alaskan lupine plant to locand.

	Gan Devetite	. has a unde-spreading root structure, which
		protects soil election
4		aids in nitrogen compands bailin soil
		· Can be used for hedicines
	Negotive im	subs: · Creates Shade over forter plants (which are
	0 ,	common in iceland), as making light
		absorption difficult
		not cation by Calthe (may cause [4]
@ UCLE	3 2019 開始	ovagrazing of native plants)

The candidate suggests benefits that are copied from the text provided in the question. The candidate has not added any additional knowledge or interpretation to this. One mark is achieved for the idea about the plants creating a shade, making light absorption difficult. Another creditworthy point is that lupines are not eaten by cattle so their excess may cause overgrazing of native plants. Two marks are awarded.

Mark for (b) = 2 out of 4

#### Example Candidate Response – middle, continued **Examiner Comments** (c) (i) A student wants to estimate the population of Alaskan lupine plants in a field. The student has: a 50 m length of string 'small wooden markers a tape measure notebook and pencil. 5 The candidate is describing Describe how the student could use this equipment to estimate the population of Alaskan lupine plants in the field. a quadrat method, so one mark for the description of the quadrat. Further detail of the method could have been added to achieve the remaining marks, for instance, counting the plants. One mark is achieved. Mark for (c)(i) = 1 out of 3 6 Temperature and salinity are (ii) Abiotic factors affect the growth of Alaskan lupine plants. both valid answers gaining both State two abiotic factors the student could measure during the investigation. available marks. 6 Mark for (c)(ii) = 2 out of 2 The candidate has not made Suggest how the student could estimate the total number of Alaskan lupine plants in (iii) reference to determining the Iceland. number of lupines per unit area and then multiplying by the area of Iceland. No marks are awarded. Mark for (c)(iii) = 0 out of 2 Total mark awarded = [Total: 18] 9 out of 18

# How the candidate could have improved their answer

- (a)(iii) The candidate provided two impacts of soil erosion when three marks were available.
- **(b)** The negative impacts were well developed, and the candidate added their own interpretation of the information given in the text. This approach would have improved their response to the benefits of using lupine plants.
- (c)(i) The candidate did not count the plants and described how the number of plants in the field could have been determined by taking an average and scaling for the whole field.
- (c)(ii) Candidates found this a challenging question. This candidate focused on the number of fields, which did not take into account the differing area of each field.

Exam	ple	Candidate Response – Iow	Examiner Comments
3 (a)	The	re are very few trees or forests in Iceland as a result of deforestation.  One impact of deforestation is climate change.	
1		Explain how forests are involved in both carbon capture and carbon storage.  carbon capture	1 It is not clear what 'it' refers to in this answer. The response 'trees stores carbon' does not explain how they do this. No
		carbon storage Trees Stores carbon to make carbon dioxide for us to breath	marks are awarded.  Mark for (a)(i) = 0 out of 2
	(ii)	[2] Deforestation may lead to soil erosion.	2 The response 'Deforestation' is ignored as it is a repeat of content already in the question. The response 'building of new houses'
2		State two other human activities that can lead to soil erosion.  1 .Pstorestention	is valid and achieves a mark as does 'mining'. Two marks are achieved.
	(iii)	Describe the impacts of soil erosion.	Mark for (a)(ii) = 2 out of 2
3		lices of habitats and trees.  The ground looses nutrients and It becomes dry and gulley.	3 The response 'loss of habitat' achieves one mark. The response 'ground loses nutrients '(infertile soil) also achieves a mark. Two marks are achieved.  Mark for (a)(iii) = 2 out of 3

# **Example Candidate Response – low, continued**

#### **Examiner Comments**

(b) The Alaskan lupine plant was introduced into Iceland in the 1960s.

The fact sheet shows some information about the Alaskan lupine plant.

#### Fact sheet about the Alaskan lupine plant

The Alaskan lupine plant grows well in Iceland's cold climate.



It has a wide-spreading root structure. The Alaskan lupine plant puts nitrogen compounds back into the soil.

The Alaskan lupine is planted in areas where soil erosion has occurred.

It is used by some people for making a herbal drink to use as medicine.

The Alaskan lupine plant grows 40 to 60 cm high and has a spread of 25 to 30 cm wide. The tall lupines create a shady canopy over shorter native plants (plants that grow naturally in Iceland).

The Alaskan lupine plant has a bitter taste compared to many native plants and is not eaten by sheep and goats. They prefer to graze on the sweeter tasting native plants.

4

Explain the benefits and possible negative impacts of introducing the Alaskan lupine plant to Iceland.

.lt. can belp the problem of soil ension and is great
for herbal drinks and medicine, it can also provide
shade for other plants in Iceland.
Although it is bitten so animals won't be able to
consume it and it grows up to 60 cm high and
has a wide spread taking up a lot of space
J (
141

The point concerning 'help with problem of soil erosion' (reduces soil erosion) is valid and achieves one mark. The rest of the response is copied from the fact sheet and achieves no further marks. One mark is achieved.

Mark for (b) = 1 out of 4

Exan	npl	e Candidate Response – Iow, continued	Examiner Comments
(c)	(i)	A student wants to estimate the population of Alaskan lupine plants in a field.	
		The student has:      a 50 m length of string     small wooden markers     a tape measure     notebook and pencil.	
		Describe how the student could use this equipment to estimate the population of Alaskan lupine plants in the field.	5 The response does not
5		The inboden markers would be used as the Alaskan	give any detail of how to use the equipment to estimate the
		Lupine and the string as its roots the tape measure is to measure how much space and how long	lupine population. No marks are achieved.
		the plant is gaing to be	Mark for (c)(i) = 0 out of 3
		[3]	
	(ii)	Abiotic factors affect the growth of Alaskan lupine plants.	
		State <b>two</b> abiotic factors the student could measure during the investigation.	6 No response is provided. No marks are achieved.
		1	Mark for (c)(ii) = 0 out of 2
	(iii)	Suggest how the student could estimate the <b>total</b> number of Alaskan lupine plants in Iceland.	7 The suggestion given does not
		The student could count the number of plants	give an estimate of the total lupine plants. No marks are achieved.
		or measure the distance it takes up and calculate the total number-	Mark for (c)(iii) = 0 out of 2
		[2]	Total mark awarded = 5 out of 18

## How the candidate could have improved their answer

- (a)(ii) The candidate gave 'deforestation' as a response. This was ignored as it was a direct lift from the question. This approach was unlikely to achieve credit.
- **(b)** The candidate needed to add explanations to the fact sheet information. For example, 'can be used for herbal drinks that can be sold so has an economic benefit.' Four impacts were required for this four-mark question. Separating the response into benefits and negatives may have helped the candidate structure their answer.
- (c)(i) and (iii) The candidate did not describe a method that would have given the desired outcome. Candidates who had practical, hands-on experiment of this kind of investigation were likely to be able to apply the methodology in the unfamiliar contexts. Methods should have been described in a logical order.

#### Common mistakes candidates made in this question

- (a)(i) Candidates found this question particularly challenging. Carbon capture, respiration and photosynthesis were often confused. Very few were able to suggest how forests were involved in carbon storage.
- (a)(ii) Fertilisers and pesticides were common, incorrect answers.
- (a)(iii) Many answers described what eroded soil looked like; these did not answer the question.
- (b) It was common to see large sections of the text repeated in answers and this approach rarely achieved credit.
- (c)(i) Candidates were not confident describing the use of the equipment in the investigation. Descriptions were frequently irrelevant or confused. This question was often left blank.
- **(c)(iii)** Very few candidates were able to suggest how the total number of plants in Iceland could be estimated. This question was often left blank.

Cambridge Assessment International Education
The Triangle Building, Shaftesbury Road, Cambridge, CB2 8EA, United Kingdom t: +44 1223 553554
e: info@cambridgeinternational.org www.cambridgeinternational.org

Copyright © UCLES December 2019